WEST VALLEY VILLAGE LOT 1 WILDFIRE SAFE PLAN

BLACKSTONE EL DORADO

AMENDMENT C

Prepared for:

Lennar Homes

Prepared by:

William F. Draper

Registered Professional Forester

#898

4645 Meadowlark Way
Placerville, CA 95667

January 8, 2014

Amendment C Lot 1

Approved By:	1-8-14 Date
Fire Marshal	
El Dorado Hills Fire Department	
Daining	1-13-14 Date
Darin McFarlin, FC	Date
Fire Prevention	
California Department of Forestry	
And Fire Protection	
Prepared by:	
11/m 27/11 4021	1-13-14
William F. Draper	Date
DDC 4909	

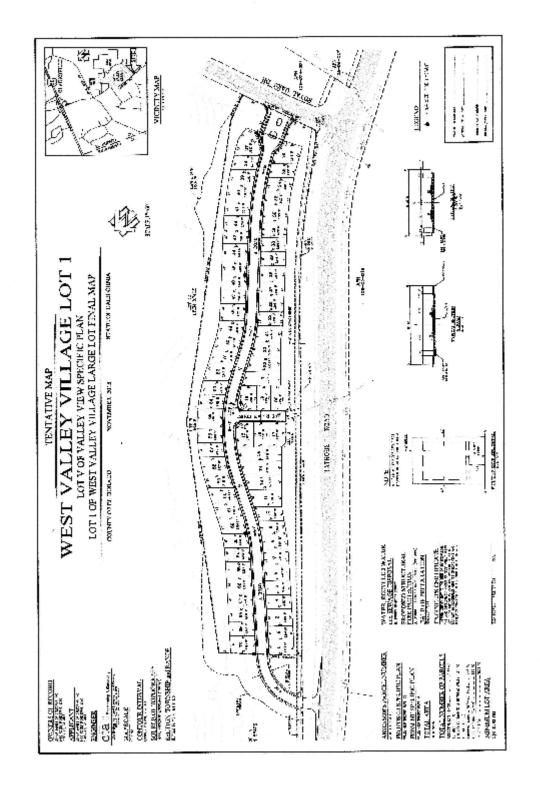


Amendment C Lot 1

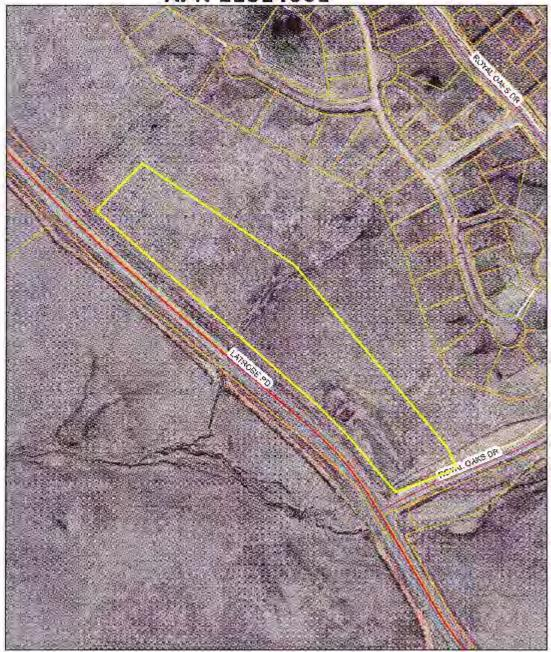
Amendment C is specifically for the development of Lot 1 in the West Valley Village. APN: 118-140-61 is 7.85 acres and will be developed into 70 lots. This amendment is a part of the original Wildland Fire Safe Plan developed in 1999 and amended in 2006 with Amendment A and again in 2007 with Amendment B. All conditions remain in effect from those amendments and original plan.

Amendment C is for the purpose of re-enforcing existing Wildland Fire Safe Mitigation measures previously developed and adopted for this area. Special emphasis needs to be placed on the following:

- Title 14 section 4290 of the Public Resources Code (PRC) is in effect.
- All gates must meet the current standards of the El Dorado Hills Fire Department and as specified in Amendment A.
- All open space shall be either landscaped and irrigated or meet the requirements established in Amendment A.
- All perimeter fencing shall comply with the standards set in Amendment A.
- All setbacks and construction requirements shall be in accordance with El Dorado County Development Services.




APN 11814061



Asdais Copyright 2003 2004 2006,2007,2011 All Rights Reserved

Disclaims: This deployer was our clied from unvertied public and provide an uses and is fluctrative only. No representation is made as unaccountry of this information, Particle burgaries are particularly unreliable. Users make use of this dependent at their contribution.





Hap displayed in State Plane Coordinate System (NAO 1983 California Zone 2, facts)

Provided OSCONDAMENT Literate County Consequent visition